Click to enter >



## How to respond to planning applications: an 8-step guide

In association with





The Campaign to Protect Rural England (CPRE) fights for a better future for England's unique, essential and precious countryside. From giving parish councils expert advice on planning issues to influencing national and European policies, we work to protect and enhance the countryside. We believe a beautiful, thriving countryside is important for everyone, no matter where they live. Nationally, we don't own land or represent any special interests.

Our members are united in their love for England's landscapes and rural communities, and stand up for the countryside, so it can continue to sustain, enchant and inspire future generations.

We are a grassroots organisation, with a branch in every county, more than 200 local groups and 60,000 members and supporters. Our Patron is Her Majesty the Queen and our President is Bill Bryson.

#### Campaign to Protect Rural England 128 Southwark Street London SE1 0SW

**T** 020 7981 2800 **F** 020 7981 2899

**E** info@cpre.org.uk www.cpre.org.uk www.planninghelp.org.uk

CPRE is a company limited by guarantee, registered in England (4302973), and a registered charity (1089685)

## **IIIINALC**

The National Association of Local Councils (NALC) is the national representative body for 9,000 local councils throughout England. In all there are over 80,000 community, parish and town councillors across England. These councillors, who serve electorates ranging from small rural communities to major cities, are all independently elected.

The councils have powers to raise their own funds through

council tax. Local councils provide employment for over 25,000 staff while their annual expenditure exceeds £500m. Together, they can be identified as one of the nation's single most influential grouping of opinion formers. Around 16 million people live in communities served by local councils nationally – this represents up to 30% of the population. Over 200 new local councils have been created since 1997.

#### National Association of Local Councils 109 Great Russell Street London WC1B 3LD

**T** 020 7637 1865 **F** 020 7436 7451

**E** nalc@nalc.gov.uk www.nalc.gov.uk

### How to respond to planning applications: an 8-step guide

### Contents

	Introduction	2
	The planning application process: a summary	3
	The eight steps:	
	<b>1</b> Look at the planning application	5
	<b>2</b> Visit the site of the proposed development	11
?	<b>3</b> Decide your stance on the application	13
	<b>4</b> Examine the development plan	17
	<b>5</b> Decide on your action	23
	<b>6</b> Put your comments in writing	25
	<b>7</b> Gather support	29
	8 Speak at committee meetings	33
	Special cases	35
	Glossary	41
	Appendix 1: How planning applications are assessed	49
	Appendix 2: Sample letter/email of support	51
	Appendix 3: Sample letter/email of objection	57

#### Introduction

### Why is the planning system important?

England's planning system shapes new development all over the country, making sure it's positive for people, the economy and the environment.

The system exists to ensure that development is in the public interest, weighing up its economic, environmental and social benefits and drawbacks. It plays a key role in making sure the places where we live and work are attractive, vibrant and well designed.

The planning system can make sure that development supports regeneration which meets the needs of local communities. It can support the development of affordable housing. It can make sure that new development in historic areas takes into account its surroundings. And it can prevent development where it would cause unacceptable environmental damage.

Most significant development in England needs planning permission from a local planning authority to go ahead. The first stage of this usually involves the person or organisation that wants to carry out the development submitting a planning application. Around 500,000 planning applications are submitted every year.

The planning system aims to ensure that all views on new development are taken into account. Members of the public are entitled to see and comment on all planning applications. This is your chance to press for planning decisions that are positive for your local community.



### Introduction









### How this guide can help you

We've put together eight simple steps to take if you want to find out more about a planning application, and support or challenge it.

Whether you have a special interest, like archaeology or wildlife, or more general concerns about the kind of development your area needs, this guide will help you present your views appropriately, effectively, and to the right people.

### The planning application process: a summary<sup>1</sup>

When a local planning authority receives a planning application, it is bound by law to publicise it. For applications for major development it must publish a notice in a local newspaper and either post a notice on the site that passers-by can see, or notify the occupiers and owners of adjoining properties.

Alongside inviting the public to comment, local planning authorities have to consult a range of organisations whose interests may be affected by a proposed development. These can include, for example, the local highways authority if the development could mean an increase in traffic. Issues concerning waste, water or air pollution are referred to the Environment Agency, and Natural England assesses applications that could affect wildlife.

Members of the public have a few weeks to comment on a planning application. The deadline for comments is 21 days from the date a site notice is put up or notice is served on neighbours, or 14 days from when an advert appears in a local newspaper. Parish and town councils have 21 days from the date they were notified to make an official comment.

<sup>1</sup> This is set out in the Town and Country Planning (Development Management Procedure) Order (2010)

### Introduction

Local planning authorities will either approve the application, sometimes with conditions or obligations, or refuse it. In either case, the authority must give reasons for its decision.

Local planning authorities should usually make a decision within eight weeks. If it takes longer, the applicant can appeal to the Secretary of State with responsibility for planning.

In some circumstances, for example if the application concerns development on or around Green Belt, outside of town centres, on playing fields, in World Heritage sites or in flood risk areas, and the local planning authority intends to approve it, they will, in some circumstances, have to inform the Secretary of State with responsibility for planning<sup>2</sup>. The Secretary of State may then 'call in' the application and make a decision on it following a public inquiry, taking the matter out of the local planning authority's hands. This call-in right applies to any planning application, but is generally used only for major development or in particularly controversial cases.

<sup>&</sup>lt;sup>2</sup>According to the Town and Country Planning (Consultation) (England) Direction (2009)

## **STEP 1**

# Look at the planning application





Look at the planning application



### Do you know of a planning application in your area and want to find out more about it? The first step is to review the application on your local planning authority's website or at their offices.

But before that, you have to work out who makes the planning decisions in your area, so you know where to go. If there's a twoor three-tier local authority system, consisting of a county and district council, in most cases with a parish or town council as well, you'll find the majority of decisions are taken by your local district or borough council. However, where a unitary authority is in place, it will act as the local planning authority.

Local planning authorities are required by law to keep a public register of all planning applications, which you should be able to access easily. A hard copy of planning applications, along with any maps, plans and supporting documents, is usually kept at the local planning authority's main office. All applications, plans and supporting documents must also be available online. If you struggle to find the application you're looking for, contact your local planning department's duty officer.

### Looking at planning applications: top tips

## **1** Call in advance

If you decide to visit the authority, phone the planning department first to find out their opening hours and to check that the relevant, up-to-date file will be available. Some local planning authorities require you to request files a few days in advance. The planning register must be available for the public to see 'at all reasonable hours', but what this means in practice varies between authorities. **354,000** APPLICATIONS WERE APPROVED BY DISTRICT LEVEL AUTHORITIES IN 2010, OUT OF 482,000 SUBMITTED

### **Step 1** Look at the planning application



### **2** Take copies of documents

The law dictates that local planning authorities should let you take copies of planning applications and related documents. You may be charged for photocopying. Some authorities have been known to charge just to retrieve (not photocopy) environmental information. Under the Environmental Information Regulations (2004), they should no longer do this, unless the information has commercial value.

### **3** Look on the register for previous applications

Finding out about past planning applications for a particular site can give you lots of relevant information. For example, if you're supporting a development turned down in the past because there wasn't enough public transport, you could focus on suggesting ideas to solve this problem. You should also look at recent planning applications in the wider area to get a picture of any development trends, and how they could affect the economic, social and natural environment of the area as a whole. This record of past applications is sometimes referred to as the 'planning history' of a site, and local authorities often charge for providing it because it has commercial value. You can look up a site's planning history by using the planning register or your local planning authority's online application database.



45% of all planning applications in 2010 were for householder projects

Planning can encourage developers to include technology for generating renewable energy in the design of new buildings. ►

Look at the planning application



### Go to your town or parish council if you can't see the planning register

If you have one, your town or parish council may be able to help if you have trouble getting in to see the planning register at your local planning authority. They usually receive copies of all planning applications in their area, provided they have made a written request for them, and should be happy to share them with you. If your parish or town council doesn't already get copies of planning applications, you could remind them that they're legally entitled to do so. The parish and town clerks are likely to be your best point of contact for this. Their contact details should be available on the parish notice board or from your local planning authority.

### What to look for in an application

You'll have to examine the planning application very carefully to find out exactly what a proposed development consists of and how it could affect your local community. You may also find it useful to look at other applications for the same area, to get a wider picture of how new development is likely to shape its future.

Planning applications and accompanying documents should describe the proposed development's size and location, how it will function, and its relationship with the immediate surroundings.

You should concentrate your support or objections around these three main issues, because they're the key things – the so-called 'material considerations' – that decision-makers will take into account. It can be valuable to cover other concerns, but keep your focus on these main issues. For example, complaining that you don't like terraced houses, or that a building will spoil your view, will be less relevant than saying that a new development proposal doesn't take account of flood risk. Equally, saying that you support an application because you think it will improve property values is not really relevant, but you could give your support because you think the proposal will improve the quality of local public spaces.

Look at the planning application




### **OF ALL PLANNING APPLICATIONS IN 2010 WERE** FOR MAJOR DEVELOPMENT

### The application may also include other information on:

- surface water and sewerage;
- vehicle and pedestrian access:
- other adjacent land owned by the applicant;
- details of any tree felling (although the application may not show precisely the trees proposed for felling);
- materials to be used in the development;
- design of the buildings and the direction they face; and
- what the applicant intends to use the development for.

### How to find out about new planning applications in your area:

- ask your local planning authority to send you a weekly list of planning applications. There is often a charge for this service. Many local planning authorities provide the service by email and this option is more likely to be free;
- ask your local planning authority to let you know about any application that is likely to be of interest to you;
- contact your parish or town council, who are legally entitled to receive copies of all planning applications in their area;
- keep in touch with your local CPRE district or county group, which usually gets weekly lists of planning applications; and
- scan local newspapers for information about more significant applications.



Look at the planning application



### Looking at an application: your checklist

- Look for information not only in the planning application, but in all the other documents, plans and drawings provided by the applicant.
- Check to see if the application constitutes a special case, which may have a bearing on your response (read more about special cases on page 35).
- Satisfy yourself that the description of the proposed development accurately reflects what it will be like in reality. If planning permission is granted, it will be on the basis of the development matching up to what's described in the application form, so seek clarification now from the local planning officer, applicant or landowner if you're unsure about anything.
- Applicants are required by law to provide a certain amount of information along with a planning application. The application should only be considered once they've provided it. Certain types of application require extra information. For example, applications for retail development outside town centres sometimes require an impact assessment. This considers how the development could affect existing town centre businesses. If you need more detail about a proposal, ask your local planning authority to make sure the applicant provides all necessary information.
- Remember that planning officers are there to help. Ask for advice if you're unsure about how to interpret an application, or what the wider effects of the proposal might be. Contact them by phone or email, or, if necessary, make an appointment to see someone in the planning department.

## **STEP 2**

# Visit the site of the proposed development

 $(\mathbf{l})$ 



Visit the site of the proposed development



### Once you've looked at the planning application, the next step is to visit the site so you can build up a mental picture of the development and its likely effects.

Remember that you could be trespassing if you go on the site without permission. Stick to public rights-of-way, or get permission from the landowner before visiting.

### There are lots of things you should consider during your visit:

- Is the application accurate? Are local features like rights-ofway, trees, hedges and boundary fences shown? Are the maps up-to-date? Are all properties marked? Does the application correctly describe how the site has been used in the past?
- How well would the development fit into its surroundings? Would it blend in, dominate or provide a welcome contrast? Is it a sympathetic design? Remember that details as simple as the alignment of a roofline, its design and pitch or the materials used can affect a development's impact on its surroundings.
- If it's a larger development, how will it affect the local area, particularly the road network?
- Could it lead to further development? Would this be beneficial or damaging?
- Does it meet a need in your area for a particular type of development, for example affordable housing or small business units?
- Has the site been developed before? How well connected will the development be to local services such as public transport, shops and schools?

Next >

## **STEP 3**

# Decide your stance on the application



Decide your stance on the application



### Now that you've looked at the application and visited the site, you can decide what your stance on the application will be.

Local planning authorities' decisions on planning applications are guided mainly by the policies in their 'development plan'. Your criteria when judging an application may be different. For example, you may have a particular interest in protecting local wildlife, or improving local services in your area.

### Taking a view on the proposal: top tips

## **1** Set clear objectives

Consider what you want new development in your area to achieve, and establish some clear objectives against which you can judge proposals. This will make your case to the planning authority more persuasive. Remember that good development can enhance the environment.

### 2 Use local knowledge

If you know the area well or have specialist knowledge, you may be able to give the planning authority useful information. Try to get as much local knowledge as possible. Find out anything that could be relevant, from groups of trees particularly valued locally to whether there's a need for affordable housing in the area.

## **3** Think long term

It's important to take a long-term view of a development's impact. Consider the future consequences of the development and whether the proposal will help achieve sustainable development in the area. 483,500 PLANNING APPLICATIONS WERE SUBMITTED TO DISTRICT AUTHORITIES 2009-2010

**355,800** PLANNING PERMISSIONS WERE GIVEN BY DISTRICT AUTHORITIES 2009-2010

### **Step 3** Decide your stance on the application



Get together with other interested locals and ensure that you consider the pros and cons of a potential development. ►



### 4 Consider the potential pros and cons of the proposal

For example, will it put a building or derelict site to better use? Will it meet a local need for a certain type of development? Perhaps you are concerned that the proposal is not designed to complement local character, or that it might damage an important wildlife habitat? Some potential negative impacts can be addressed by asking the local planning authority to put conditions or obligations on any planning permission granted. If this is successful, keep an eye on any future planning applications for the site in case there is an attempt to have the conditions or obligations removed or changed.

## **5** Stick to principles

Is a point of principle at stake which overrides the short-term questions surrounding a development proposal? For example, you might want to support the development of a new employment site that will bring jobs to the area. Or you may want to oppose an application that would destroy something historic.

Decide your stance on the application



## 6 Consider if it's setting a precedent

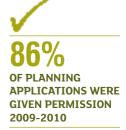
Could a poor decision on a planning application set a precedent for a pattern of development that you do not believe is sustainable? For example, a small development outside a village's development boundary may create housing. But in the long term could it lead to an unplanned expansion of the village?

## 7 Imagine cumulative development

Could a proposal, broadly acceptable in itself, be a steppingstone to something that would be unacceptable? For example, is there a risk that a house built for seasonal renting to holiday makers could one day be sold off as a permanent home in an area where this would normally be inappropriate?

## 8 Consider the potential for improvement

Always look to see if there are improvements that could be made to the proposal, either through changes to the proposed development itself or through the use of planning conditions. Improvements could include design alterations or measures to make sure that the development uses less energy, water or raw materials.







## **STEP 4**

# Examine the development plan



Examine the development plan



## The next thing to do is to look at your area's development plan.

A development plan sets out agreed planning policies for your area and is the background against which planning decisions are made. Most local planning authorities now publish their plans online. Your local library will keep a hard copy, or you can buy one direct from your local planning authority.

The final decision on any planning application must be taken in accordance with the development plan for the area, unless special circumstances (known as material considerations) apply.

When deciding what stance to take on a planning application it is vital to study the development plan closely and identify any policies that are relevant to the case. Be prepared to quote these policies when you put forward your arguments for or against the proposal. If policies in the plan contradict your stance, you will need to argue why they do not apply in this particular case.

### What's in the development plan?

The development plan is made up of a number of documents.

It will include any development plan documents from your district or borough authority's local plan. Every local planning authority is required to prepare a local plan, which outlines how the area will develop over the following 20 years or so. A new style of local plan was introduced in 2004, called local development frameworks. These are now referred to simply as 'local plans', but their basic structure remains the same.

Before 2004, development plans were made up of local plans from district councils, structure plans by counties and unitary development plans by unitary authorities. Some authorities' development plans will still include 'saved' policies from these old plans, as they're still working on their new post-2004 development plan. **£4.9bn** WAS RAISED FROM PLANNING OBLIGATIONS IN 2008-2009

### **Step 4** Examine the development plan



OF ALL APPLICATIONS ARE CLASSED AS 'MAJOR' DEVELOPMENT For the time being, the development plan also includes policies in regional planning documents, formerly known as regional spatial strategies. A significant new piece of legislation, the Localism Bill, which is currently making its way through Parliament, will abolish regional planning. We expect that the Localism Bill will become law in late 2011 and the reforms will be rolled out in April 2012.

The Localism Bill is also introducing a new neighbourhood planning tier. If neighbourhood development plans are developed in your area and go through a referendum successfully they will also become part of your development plan.

### Which plan to use

You may find that more than one version of the development plan is available on your local planning authority's website. You need to focus on the version that is 'formally adopted', because this will carry the most weight with decision-makers. However, sometimes the formally adopted version is some years old, and the local planning authority is in the process of

The development plan outlines the amount and type of development, and where it will take place, in your area for the next 15-20 years. ►



### **Step 4** Examine the development plan

updating or producing a draft new plan. If the formally adopted plan is over five years old, and/or the draft plan has already been through at least one round of consultation, then the draft plan is also likely to have some force.

### **Supplementary planning documents**

Supplementary planning documents, usually included in the local plan, can give further context and detail to development plan policies. These documents can include design guides, or address development in a certain neighbourhood or affordable housing policy for the area.

These documents are not part of the statutory development plan. They don't have the same weight when local planning authorities are considering planning applications. But they can be a material consideration. They are likely to be particularly useful if the authority consulted the public during their preparation and they've been subject to a council resolution by the local planning authority adopting them. Public consultation is required before any new supplementary planning guidance can be considered to carry weight in decisions on planning applications.





 The development plan will specify the best sites for new development in your area. Is the application you are looking at for development on one of these sites?



Examine the development plan



### **Material considerations**

Material considerations can include:

- government policy;
- opinions put forward during the application stage;
- the designated status of a site or its surroundings (for example, if it's an Area of Outstanding Natural Beauty);
- the planning history of the site including existing planning permissions, previous refusals and appeals; and
- the effect on a conservation area or listed building.

A particularly important new material consideration, called the 'presumption in favour of sustainable development', is currently being introduced as part of the new national planning policy document, the National Planning Policy Framework. The presumption in favour of sustainable development states that if a development plan is 'absent, silent, indeterminate or where relevant policies are out of date' with regard to a development proposal, planning permission should be granted.

### Two types of policies in development plans

Development plan documents are generally made up of two types of policies: site-specific and generic development control (or general) policies.

Site-specific policies set out how the local planning authority will deal with planning applications in a particular place, such as a conservation area.

General policies set out how the local planning authority will deal with planning applications for particular types of development, such as housing, retail or industry. These sometimes include strong indications of the locations that the local planning authority does – and does not – consider suitable for a given type of development.



PARISH COUNCILS ARE ENTITLED TO RECEIVE COPIES OF ALL PLANNING APPLICATIONS

Examine the development plan



### If the development plan doesn't say what you want it to

If the plan clearly implies support for a proposal you are opposed to, and material considerations don't help, you may need to consider adjusting your stance. It may be that trying to improve the details of the planning application is the best approach to take. It's worth checking whether local policies are in line with current national planning policy. If not, they carry less weight.

### Influencing future development plan policies

You will not be able to overturn a policy in the development plan simply by opposing a planning application. However, you may be able to influence your area's development plan when it's updated, so that it better represents the interests of your community and environment.

### **Development plans and national policy**

Plans at the local level have to generally agree with national planning policies. If you are dealing with a more substantial planning application, you may find that these general policies are also relevant in their own right.

Higher level planning policy is set out in national planning policy and circulars. National policy covers a broad range of topics, including Green Belt and flood risk. The Government is currently in the process of replacing existing national planning policy with one National Planning Policy Framework, which once adopted will set out the Government's stance on all types of development. **1947** - THE PLANNING SYSTEM WAS OFFICIALLY ESTABLISHED

## **STEP 5**

## Decide on your action





#### **Step 5** Decide on your action

### Now it's time to decide what action you're going to take on the planning application.

### You could:

- support the application because it will have benefits for the local area, either now or in the long run;
- support the application but ask for details of the proposed development to be reconsidered and changed;
- take no action, since the proposal's overall effect would be neutral or of little relevance to your particular interest;
- register an objection to the application, but suggest action that could be taken to address your objection, such as amending the proposal or attaching planning conditions or a planning obligation; or
- request that the application be refused permission because of its adverse effects, which can't be dealt with satisfactorily by using conditions or obligations.



LOCAL PLANNING AUTHORITIES ARE LEGALLY REQUIRED TO KEEP COPIES OF ALL PLANNING APPLICATIONS ONLINE



 Planning can make sure that residential streets prioritise pedestrians and cyclists over cars.

## **STEP 6**

# Put your comments in writing





Return to contents

### Step 6

Put your comments in writing



When you're completely clear on your position, the next step is to make your comments in writing to the planning authority before the appropriate deadline. You must do this if you want your comments on a planning application to be properly considered.

You can find a sample letter/email in appendix two and three.

### Writing your letter or email: top tips

## **1** Refer to the development plan

List development plan policies that support your case and explain why. Recognise and respond to development plan policies that conflict with your views. Explain what other planning issues you believe should affect the decision.

## **2** Consider the public interest

Explain how the development affects the local community as a whole. Avoid focusing on issues such as land ownership, the effects of the proposal on the value of neighbouring property, or the personal circumstances of the applicant.

### **3** Be clear and courteous, avoid personal issues and concentrate on the facts of the case

Separate out each point you want to make. Explain what you want to happen and, where appropriate, suggest conditions you want to see put on the application to improve the sustainability of the proposal. Try to be concise.

PLANNING CONDITIONS CAN ENSURE NEW DEVELOPMENTS ARE BUILT IN LOCAL STONE

Put your comments in writing

21 days - THE LENGTH OF TIME PARISH COUNCILS HAVE TO COMMENT ON A PLANNING APPLICATION

### Get comments in on time

You'll generally have two weeks to respond to a planning application. If possible, get your comments in before the deadline. If this is impossible, send a short letter summarising your views within the deadline and follow it up later with more detailed comments. Late comments may be taken into account, particularly if your views don't cause any delay in the decision, but you can't rely on this.

If you're sending an email, remember to include a postal address.

### **5** Consider approaching the applicant

You could approach the applicant to let him or her know your views or to persuade them to improve the application, either before or after you write your letter/email.




Planning plays an essential role in facilitating high quality new development, while maintaining a distinction between town and country.



Put your comments in writing





 Planning delivers every scale of development, from house extensions and new shops to power stations.

Next >

# **STEP 7**

# Gather support





**Step 7** Gather support



Telling the local planning authority your views is just the start of the process. You'll need as much support as possible, from within the local planning authority and the community, to make sure that the authority's decision takes account of your views. The more people who agree with you, and are willing to say so, the stronger your case will be.

For most major cases (unless the Government decides to call in the application), local planning authority councillors make decisions on planning applications. The planning officer should report the existence and gist of your written comments to the councillors when they meet as the planning committee. Don't assume members of the committee will read your letter directly.

### Influencing decision-makers: top tips

## **1** Meet your local planning officers

A few days after you submit your views to the planning department, phone the case officer at the planning authority to make sure your comments have been received and to ask how they are likely to be treated. You might want to arrange a meeting with the officer involved to explain your case. Face-toface, you may be able to bolster arguments that the authority thinks are weak, or argue against different viewpoints.

The planning officer handling the application will write a report to councillors to help them decide whether to grant planning permission. The officer may include a summary of your comments in the report.

### **Step 7** Gather support



### 8 WEEKS - THE TIME LOCAL PLANNING AUTHORITIES SHOULD TAKE TO DECIDE NON-MAJOR PLANNING APPLICATIONS

You're legally entitled to look at the planning officer's report to the councillors' planning committee at least five days before they meet to make a decision. It's important to take this opportunity. You'll be able to see what information councillors are being given, and what decision the planning officer recommends they make. It will help you know how to brief councillors if you get a chance to speak at the meeting where a decision will be made and give you time to alert the local media if necessary.

Sometimes a planning decision is delegated by the councillors to the chief planning officer. Different authorities have different arrangements for delegating decisions but it is normal practice for council officers to take decisions on most minor applications. Try to find out early on who will decide on your particular application, and when, as this will affect what other action you need to take.

## **2** Approach your local councillors

It's a good idea to write to, phone or meet councillors before the decision is taken to make sure your views are heard. Ask the chief executive's office or administration department in your local planning authority for their names and contact details, or look at the local planning authority's website. It's especially important to contact the councillors representing the ward affected by the planning application.

Use whatever means you can to make sure that your case has a high profile, so that the right decision is made. This could include informing the media or organising a letter-writing campaign in response to an application. ►



### **Step 7** Gather support

Suggest a site visit by councillors if you think an issue can only be fully appreciated on the ground.

Note that currently councillors can't say which way they will vote before a committee meeting. The Localism Bill, when it comes into force in 2012, will change this, allowing councillors to give their view on an application before the committee vote.

Whether you're supporting or opposing a planning application, give councillors the reasons for this. You might also want to suggest conditions that should be attached to any planning permission granted.

Your goal is not only to convince the councillors that you have a case in planning terms, but to demonstrate the support your case has in the local community. Planning officers are mainly interested in the planning arguments, but councillors will often give weight to wider views. Planning is not a science and councillors may judge the issues differently from officers.

Liaise and coordinate your efforts with groups like the parish council, local organisations (CPRE group, the Women's Institute and residents' associations, for example), local businesses, your MP, community leaders, and organisations the planning authority might consult (for example, the Environment Agency or Natural England). A petition signed by locals can also be helpful, although lots of individually signed letters tend to carry much more weight.

## **3** Approach the right councillors

It makes sense to approach the councillors who sit on the planning committee and take the decision. Your ward councillor may be permitted to attend and speak on behalf of local people at a meeting you organise, even if not on the committee. Pay special attention to the views of the councillor who chairs the committee and steer clear of party politics. Councillors are required to make planning decisions on grounds relevant to planning, not on party lines. **13 weeks** - THE LENGTH OF TIME IT SHOULD TAKE TO DECIDE ON MAJOR PLANNING APPLICATIONS



## **STEP 8**

## Speak at committee meetings



Speak at committee meetings



### Speaking at the committee meeting where the application you're interested in is being considered could make all the difference to your chance of success.

Councillors tend to respond to strong local feeling. Some councils give the public the chance to speak for a few minutes at meetings to express their views.

### How to organise speaking at a meeting:

- contact your local planning authority to ask if it allows interested members of the public to speak at committee meetings. The procedures on whether and when people are allowed to speak vary by local planning authority;
- give early notice that you want to speak. Some local planning authorities require you to give this notice when you submit your written comments on a planning application;
- if you're allowed to speak, confirm the date and location of the meeting and how long you will be allowed to speak for; and
- find out who else is speaking at the meeting and make sure you put any shared views across strongly and avoid repetition. If the local planning authority won't provide this information, you can use the planning officer's report to the committee, which should identify the most significant responses to the application.

 $\square$ 

APPLICATIONS FOR MAJOR DEVELOPMENT ARE ADVERTISED IN LOCAL NEWSPAPERS



PLANNING APPLICATIONS HAVE TO INCLUDE A MAP OF THE DEVELOPMENT SITE

## In some cases, special rules apply to how local planning authorities consider planning applications.

To comment effectively on a planning application, you should be aware if a development:

- involves a special type of planning application (this will be stated on the application);
- affects a special area, which is subject to tighter planning controls;
- is affected by a special type of development plan;
- needs consent under special legislation as well as planning permission;
- is subject to an environmental impact assessment;
- is deemed an exception to 'permitted development' (which allows certain kinds of development without express planning permission) so does not have the automatic planning permission it otherwise would;
- gives the planning authority some control over the external appearance of the development before submitting the planning application;
- is a local planning authority's own development proposal; or
- involves a retrospective planning application.



Planning delivers important new transport infrastructure. ►

### **Special types of planning application**

You should pay particular attention to planning applications falling under any of the four categories below. Your comments in these cases are likely to be especially valuable:

- renewal of a temporary planning permission;
- removal or variation of conditions placed on a previous planning permission;
- outline applications, which establish whether a development is acceptable in principle, before time and money is spent sorting out the details. These applications apply only to the erection of buildings. Where an outline application is permitted, the details will be 'reserved' for future discussion or approval. It is important to comment on an outline application, as this could be your only opportunity to influence whether the scheme should go ahead at all. Only the finer points of the development will be up for debate later; and
- renewal of expired planning permission. Standard planning consents expire after five years.

### **Special areas**

It's more likely that a development will face stricter planning controls in some areas as opposed to others.





PLANNING AND COMPULSORY PURCHASE ACT 2004

 Planning can encourage developers to create energyefficient buildings, and to use innovative design that complements its surroundings.

For example, in conservation areas there are typically stricter than usual controls over buildings, satellite dishes, work to trees including felling, and demolitions. In national parks and the Broads, fish farming and extensions to farm buildings are more tightly controlled. In Green Belt areas, inappropriate development is generally not allowed (government policy on Green Belts explains what 'inappropriate development' is).

In general, special rules apply in National Parks and the Broads; Areas of Outstanding Natural Beauty; conservation areas; internationally important wildlife conservation sites – Special Areas of Conservation, Special Protection Areas and Ramsar sites; sites designated as nationally important for wildlife or geology, such as National Nature Reserves and Sites of Special Scientific Interest; and Green Belts.

## **Special protection**

As well as planning permission, some kinds of development need consent under other legislation:

**Listed buildings and conservation areas** benefit from extra controls under the Planning (Listed Buildings and Conservation Areas) Act (1990). Buildings are 'listed' for their special architectural or historic interest. Any proposal to alter or demolish a listed building needs listed building consent. Within a conservation area, 'conservation area consent' is needed to demolish most unlisted buildings, structures and trees.

**Hedgerows** that are deemed ecologically or historically valuable have some protection under the Hedgerows Regulations (1997). Anyone intending to remove a rural hedge must notify the local planning authority, which has 42 days to decide whether to issue a hedgerow retention notice to stop the removal. Local authorities don't have to publicise plans for hedgerow removal, but must keep a public register.

**Tree preservation orders** can be used to protect a group of or individual trees from damage or felling without the local planning authority's consent. Your local planning authority

EVERY LOCALITY IN ENGLAND IS COVERED BY A DEVELOPMENT PLAN

should be able to provide details of trees covered by preservation orders in your area.

The Town and Country Planning (Control of Advertisements) Regulations (1992) control **outdoor advertisements**. Many outdoor advertisements need 'advertisement consent'.

There are also regulations covering the **interiors of buildings**, **pollution control** and the **protection of ancient monuments**. These are not covered by the planning system.

If you're in any doubt about a particular case, ask your local planning authority what controls apply and under what legislation.

## **Environmental impact assessment**

Development likely to have a significant effect on the environment is subject to an environmental impact assessment. This helps to ensure that the environmental implications of a new development, and alternatives, are fully explored before a planning decision is made.

Certain types of development require an impact assessment automatically. Others may need one if their environmental effects could be significant. If you're not sure whether a development requires an assessment, or how to encourage the local planning authority to request one, check the government guidance in Department for Communities and Local Government Circular 02/99 – Environmental impact assessment.

If an assessment is required, the developer must present an 'environmental statement' along with the planning application. This should explain how measures taken in the development do the least possible harm to the environment and what that harm will be. Environmental statements should look at alternatives to the development proposal. The public has the right to comment on the environmental statement.

Local planning authorities should decide on planning applications for development requiring an environmental impact assessment within 16 weeks.



Planning can make sure that new development respects the unique character of an area. ►



### **Exceptions to 'permitted development'**

Some types of development, known as 'permitted development', receive automatic planning permission. They are typically small-scale or within an existing development. However, in special cases or areas the local planning authority can require a planning application to be submitted with an 'Article 4 direction'.

### Developments that require prior approval of the detail

For some developments, permitted development applies but the planning authority needs to approve the details of the proposal before development starts. In these cases, the authority has a chance to get a development repositioned or the external appearance changed, but can't question whether the development should be allowed.

A range of developments fall into this category, including outbuildings related to farming and forestry (but not new dwelling houses, where normal controls apply) and telecommunications masts under 15 metres in height.

## Local authorities' own developments

Under the Town and Country Planning (General Permitted Development) Order (1995), local planning authorities are allowed

to put up structures like bus shelters and information kiosks as permitted development. Beyond this, they often determine their own planning applications, either for development that they want to carry out themselves, or where they're making local planning authority land available for development by others.

County councils can grant themselves planning permission for their own developments, such as major new roads and school buildings. County councils also decide all planning applications in connection with minerals or waste, which are deemed 'county matters'.

## Retrospective planning applications and lawful use certificates

Development that has been started, or even completed, without permission may still be subject to a planning application. In these cases, the developer has to apply for retrospective planning permission. Arrangements for handling this kind of application are the same as for any proposed development. If the application is unsuccessful, action should be taken by the local planning authority to remedy the damage done by the development.

Another option is for owners of the land in question to apply for a certificate of lawful use. Under the Town and Country Planning Act (1990) there are two types of lawful use certificates: certificates of lawfulness of existing use or development (CLEUDs) and certificates of lawfulness of proposed use or development (CLOPUDs). Local planning authorities would grant such certificates only where it was proved that the use of the land has not breached planning controls. If you're faced with such an application and you have proof that planning controls have been, or will be, ignored, you should make the local planning authority aware. 91% OF PLANNING DECISIONS WERE DELEGATED TO LOCAL AUTHORITY OFFICERS IN 2009-2010

## **Change of use**

All buildings are classified as having a use, for example, retail. Planning permission is generally required if you want to change this use. Some use changes count as permitted development so don't need planning permission. For example, changing a hot food takeaway to a shop is permitted development.

## Conditions

Planning conditions are provisions attached when planning permission is granted. They can:

- limit development rights for a particular site;
- modify the proposals in a planning application by, for example, reducing the size of the site allowed to be developed. On sites worked for minerals or waste disposal, conditions can include restoring soil and/or 'aftercare' – restoring the land so it's fit to be used for a particular purpose;
- govern the occupancy (though not the ownership) of dwellings used by agricultural workers; and
- grant planning permission only to one person, rather than leave it in force for a site regardless of the owner, as is usually the case.

Only local planning authorities can enforce conditions. Conditions can't involve cash payments by the developer, either voluntarily or at the request of the local planning authority. Developers can seek to have conditions removed or amended by appealing to the local planning authority.

The Government has five tests for conditions: they must be necessary; relevant to planning; relevant to the development to be permitted; enforceable; and precise and reasonable.

## **County council**

The upper tier of the two- or three-tier county shire local authority structure in England. County council responsibilities include transport, schools and administrating births and marriages.

## Development

Most development needs permission to proceed. Development has a legal definition, found in section 55 of the Town and Country Planning Act (1990). There are two parts to the definition. Firstly, 'operational' development is defined as the carrying out of building, engineering, mining or other operations in, on, over or under land. Secondly, 'changes of use' is defined as making any change in the use of buildings or land.

## **Development plan**

A development plan sets out the policies and proposals for the development, conservation and use of land and buildings in a particular local planning authority area. The development plan is the most important consideration for local

planning authorities when they decide on a planning application.

The development plan generally includes development plan documents (DPDs) that are part of a local planning authority's local plan. This includes waste and minerals documents prepared by county councils. When the Localism Bill receives Roual Assent, which we expect in late 2011 or early in 2012, the development plan will change in two key ways. The Regional Strategies that have been part of it since 2004 will be abolished. Any neighbourhood plans that have been prepared covering any part of the local planning authority area will become part of the development plan if theu've received enough support in a referendum.

### **Development plan document**

Development plan documents (DPDs) are plans and strategies written by a local planning authority that form part of the local plan. They form part of the formal development plan, so planning decisions must be taken in line with them unless material considerations indicate otherwise.

Because DPDs form part of the formal development plan there are strict rules about the level of public consultation that must happen when putting them together. They must also undergo sustainability appraisal before adoption by the relevant council.

### **District council**

The lower tier, or where parish or town councils exist, middle tier, of the twoor three-tier county shire local authority structure in England. District council responsibilities include planning, waste collection and provision of leisure facilities.

#### **Environmental impact assessment**

This identifies and assesses the likely effects of a development on the environment. It should be done at the earliest possible opportunity and before a decision is made. Under the Town and Country Planning (Environmental Impact Assessment) Regulations (1999), an assessment is required to accompany planning applications for developments that fall under schedule 1 of the regulations, or that exceed certain thresholds and are included under schedule 2 of the regulations.

### **Government planning policy**

National planning policies that local planning authorities should take into account when drawing up development plans and other documents and making decisions on planning applications. In the past these policies have been included in Planning Policy Guidance notes (PPGs) and Planning Policy Statements (PPSs). The Government is currently consolidating and streamlining this guidance into a new National Planning Policy Framework, which is expected to be in place by early 2012.

### **Green Belt**

Green Belt is a defined area of countryside around a town or city which is protected from 'inappropriate' forms of development – as defined in government planning policy on Green Belts. There are Green Belts throughout the country, but not in every county. Green Belts aim to stop urban sprawl and the merging of settlements, preserve the character of historic towns and encourage development to take place within existing built-up areas. Quality or appearance of land is not a factor when deciding whether to designate it as a Green Belt.

## **Greenfield site**

Land not previously used for development. Greenfield is usually land last used for agriculture or forestry and is generally found next to or outside existing built-up areas.

## **Highway authority**

Highway authorities are responsible for producing the local transport plan and for managing existing or proposed new local roads in the area. In most places, the local highway authority is part of the county council, the metropolitan council or the unitary authority. Transport for London is the highway authority for London.

## Land use planning

The planning system largely provides the framework for how land is used and developed. The system aims to make sure land is used in the public interest. It also makes sure that facilities like roads, schools and sewers are built where they are needed.

## **Local authority**

An umbrella term for the administrative body that governs local services such as education, housing and social services. There are three main types of local authority structure in England:

- 1. Two- or three-tier 'shire' counties consist of a county council, under which sits a number of district councils, in turn under which in many cases sit parish or town councils. Local public services are divided between the tiers.
- Unitary authorities and metropolitan boroughs are governed by one authority responsible for most major services. Many unitary authorities are two-tier authorities however, with parish and town councils in place.
- 3. There's a two-tier local authority structure in London, with 32 London boroughs sitting beneath the Greater London Authority. Although it is legally possible to establish a parish council in London, at the time of writing none exist.

## Local plan

A portfolio or folder of documents setting out the planning strategy for a local planning authority area. Since the Planning and Compulsory Purchase Act (2004) and until recently, this type of plan was known as a local development

framework. The Government now uses the simpler description 'local plan'. The Planning and Compulsory Purchase Act (2004) replaced old style local plans, structure plans and unitary development plans. The key difference between the pre- and post- 2004 systems is that new style local plans are really a 'folder' of development plan documents and supplementary planning documents, each addressing different issues. This is in contrast to the old style plans which consisted of one development plan document, supported by supplementary guidance.

### Local planning authority

The local government body responsible for formulating planning policies, controlling development and determining planning applications. This could be a district council, unitary authority, metropolitan council or national park authority. When development involves minerals or waste, the county council or unitary authority is normally the local planning authority, and is referred to also as the minerals planning authority or the waste planning authority.

#### **Localism Bill**

A major piece of new legislation, which at the time of writing is making its way through Parliament. We expect the Bill to receive Royal Assent towards the end of 2011, when it will become the Localism Act. The legislation includes wide-ranging changes to local government, housing and planning. Significantly, the Bill abolishes regional planning, and introduces neighbourhood plans to the development plan.

### **Major development**

Major development is development that consists of mineral working; development of ten or more houses; a residential development with a site area of 0.5 hectares or more; development of floorspace of 1,000 square metres or more; and development of a site of one hectare or more.

## **Material consideration**

A factor which will be taken into account when reaching a decision on a planning application or appeal. Under section 38 of the Planning and Compulsory Purchase Act (2004), decisions on planning applications 'must be made in accordance with the [development] plan unless other material considerations indicate otherwise'. The courts ultimately decide what constitutes a material consideration. However, case law gives local planning authorities a great deal of leeway to decide what considerations are relevant, and how much weight should be given to them, each time they decide on a planning application. In practice, government planning policy is often the most important material consideration, other than the development plan. Government policy may override the development plan if it has been consulted on and published more recently.

## **Metropolitan authority**

Metropolitan authorities are essentially the same as unitary authorities. They provide a one-tier, or where parish or town councils exist two-tier, structure of local authority in England. The responsibilities of metropolitan authorities include education, planning, waste disposal and social services.

## Minerals and waste development plan documents

Following the Planning and Compulsory Purchase Act (2004), these will progressively replace minerals and waste local plans. They contain the authority's policies on disposing waste and on the working and apportionment of minerals.

## National park authority

National park authorities are responsible for the governance of national parks. They are obliged to conserve and enhance the natural environment of the park, and to improve opportunities for public access and enjoyment. The national park authority is the local planning authority for all English national parks.

## Neighbourhood plan

Once the Localism Bill becomes law, communities will be able to prepare neighbourhood planning documents, outlining how they envisage their area developing in the future. Details of how neighbourhood planning will work in practice are still being ironed out – go to **www.planninghelp.org.uk** for up-to-date information.

### **Obligations**

A planning obligation is a legal agreement attached to a planning permission that requires the provision of certain services or infrastructure that will make a planning proposal that would otherwise be unacceptable, acceptable in the eyes of the planning system.

There are two types of planning obligation; section 106 agreements, and Community Infrastructure Levy. Local planning authorities can use section 106 agreements to require, for example, that a certain proportion of housing on a residential development is affordable. Section 106 agreements are negotiated on a case by case basis.

Community Infrastructure Levy is a fixed amount of money that must be paid by a developer when they get planning permission. The amount paid is in proportion to the size of a proposed development, and will be set out in a document published by the local planning authority called the 'charging schedule'. This money must then be used to provide necessary infrastructure at the site; for example a new public park, school or bus shelters.

## **Parish or town council**

Parish or town councils, where they exist, are the lowest tier of local government in England. Around 30% of England's population is governed by a parish council, predominantly in rural areas.

Some urban areas, and notably Milton Keynes, are also parished.

Parish and town councils are elected bodies and have powers to raise taxes. Their responsibilities vary, but can include provision of parks and allotments, maintenance of village halls, litter control, and maintenance of local landmarks.

## **Permitted development rights**

Rights to carry out certain limited forms of development without having to make an application for planning permission. These are granted under the terms of the Town and Country Planning (General Permitted Development) Order (1995).

## Planning and Compulsory Purchase Act (2004)

The Planning and Compulsory Purchase Act (2004) was a major piece of planning legislation, which amended much of the Town and Country Planning Act (1990). In particular, the 2004 act made significant changes to the system of development plans and introduced 'sustainable development' as an objective of the planning system.

## **Ramsar site**

A Ramsar site is an area of wetland designated under the international Ramsar convention of 1975. The convention aims to conserve and protect the ecology of wetlands of international importance. Ramsar sites receive special protection in the planning system.

## Regional spatial strategy or regional strategy

Statutory Regional Spatial Strategies were introduced by the Planning and Compulsory Purchase Act (2004), and currently form part of the development plan. The Local Democracy, Economic Development and Construction Act (2009) combined regional spatial strategies and regional economic strategies to create regional strategies. Regional strategies address planning issues that cross over local planning authority boundaries, for example energy provision, longer distance transport, and protection of the natural environment at a larger than local scale. Once the Localism Bill receives Roual Assent, these strategies will be abolished.

## **Secretary of State**

The Secretary of State is the most senior government minister responsible for the work of his or her department. The government department responsible for planning is the Department for Communities and Local Government.

### **Statutory consultee**

A statutory consultee is a body the local planning authority must consult if a planning application could affect their interests. For example, the Highways Agency must be consulted on applications that could affect a major road, and the Environment Agency must be consulted on development that would affect a river or culvert.

#### Supplementary planning document

Supplementary planning documents (or SPDs) are prepared by district or unitary authorities, and form part of the local plan for an area. SPDs usually provide more detail on policies in development plan documents, for example on design or local affordable housing policy. They are not a part of the formal development plan, but are a material consideration when deciding on a planning application. Because they are not part of the development plan, SPDs do not have to be consulted on as extensively as development plan documents, and do not undergo sustainability appraisal.

### Sustainability appraisal

Sustainability appraisal assesses the economic, environmental and social impacts of a proposed policy or plan, to ensure that it would contribute to achieving sustainable development.

Development plan documents have to undergo sustainability appraisal, but supplementary planning documents do not.

#### **Unitary authority**

Unitary authorities provide a one-tier, or where parish or town councils exist a two-tier, structure of local authority in England. The responsibilities of unitary authorities include registering births, marriages and deaths, waste collection and disposal, social services, and provision of social housing.

#### Ward councillor

The subdivisions of a local authority area are known as 'wards'. A ward councillor is a person elected in local elections to represent a particular ward. It is very common for one ward to be represented by more than one councillor. Ward councillors are responsible for ensuring that the interests of all of the residents in their ward are represented at local authority level.



# How planning applications are assessed

No matter what a planning application is for, it goes through the same basic approval procedure. However, different types of application are determined against different policies and by different people.

What the application is for	Who determines the success of the application and how
Change of use of land or buildings	<b>Who:</b> The local planning authority (usually a district council or unitary authority).
	<b>How:</b> Applications are assessed against the development plan and other material considerations. The development plan must be compatible with government planning policy.
A new road or expansion of an existing road	<b>Who:</b> The highway authority (county council, unitary authority or metropolitan borough) if it's a local road; the Secretary of State for Transport if it's a trunk road or motorway scheme.
	<b>How:</b> Applications for motorway and trunk road schemes are assessed against the development plan and other material considerations. The development plan needs to be compatible with government planning policy. The processes for deciding on the proposal are governed by the Highways Act (1980).

What the application is for	Who determines the success of the application and how
A new quarry, or an extension to an existing quarry	<b>Who:</b> The minerals planning authority, which is the county council or unitary authority.
	<b>How:</b> The main policy document is the minerals development framework. It needs to be compatible with the Government's mineral planning statements. The local development framework will also be relevant.
Planning application concerning the management of waste	<b>Who:</b> In most cases, the waste planning authority (the county council or unitary authority). The local planning authority (a district council or unitary authority) will decide on some applications.
	<b>How:</b> The waste planning authority produces a waste development framework. Proposals will be tested against the policies in this and other material considerations. The local development framework will also be relevant.

# Sample letter or email of support

Your full address	R Jones 10 Main Street Small Bere BH21 4BC
Address of the local planning authority department dealing with the application, as stated on the site notice/neighbour notification/newspaper advertisement for the planning application	Development Control Services Borne District Council Civic Centre Biggerton Barset BH21 OAA
Date	5 August 2011
Name of planning officer dealing with case	For the attention of Mr D C Mann, case officer Dear Sir/Madam
Reference	PLANNING APPLICATION NO. 00/0741
One-line summary including what the application proposes, where it is (the site) and who is proposing it (the applicant)	Proposed erection of five houses adjacent to Manor Farm, Back Lane, Small Bere, by Mr E Preneur.

Interest and general view of person writing

Reference to government policy and site-specific local development plan policy which, though not yet adopted, is the most recent and has already been consulted on I write in connection with the above planning application. I have examined the plans and know the site well. I wish to offer my support to the proposal, for the reasons outlined below.

I am aware of the concerns of some in the community that this proposal for infill development will damage the character of the village. However, I believe that Small Bere is a village well suited to sympathetic and well planned expansion. Policy C14 of Borne's emerging Core Strategy (awaiting independent examination) states that the village could expand to the degree of 60 new households. In my opinion a number of high guality infill proposals, similar to this application, would meet this need in the most sympathetic way possible, avoiding the need for a new 'estate' development. The latter would be much more likely to disrupt the character of Small Bere, and would make it more difficult to incorporate the new houses into the community. In addition, the draft National Planning Policy Framework states that there should be a wide choice of high quality homes to meet people's needs; this development would help to meet the demand for such housing in Small Bere.

## Where applicable, reference to the neighbourhood plan for the area

The Small Bere neighbourhood plan is also being developed in consultation with the community and Borne District Council. The development proposal will contribute to Small Bere's ambition to become an exemplar community for reductions in carbon emissions by going beyond the high design requirements of draft policy D2, and incorporating features that will ensure these new houses are 'zero-carbon'. I acknowledge that market housing development on this site does not conform to policy H6 of the emerging neighbourhood plan, which requires that all new housing provision above that allocated for in Borne's emerging site allocations development plan document should be affordable. I think that the high quality of the proposals however, combined with the long-term sustainability of the site chosen, outweigh the force of this policy. The developer has also indicated that one of the homes on the site will be affordable: this will make a contribution to meeting Small Bere's affordable housing needs.

## Reference to government policy and to 'planning history' – the local planning authority's previous planning decisions in the area

Small Bere is a thriving village, and there is considerable demand for housing here. Applications for larger-scale housing developments have been refused in recent years because of concerns about their impact on the existing road network. The siting of this proposal is much improved on these past applications, and in line with the draft National Planning Policy Framework. It makes provision for travel by sustainable means: village facilities would be easily accessible by foot or bicycle, and bus stops for travelling either east or west to nearby towns and larger villages are within easy walking distance of the proposed entrance to the development.

Reference to other issues which affect the community as a whole, rather than individual interests. You could also mention the parish plan or village design statement, if these exist for your area

Reference to development plan generic development control policy which, though not yet adopted, is the most recent and has already been consulted on, plus references to further issues of concern to the wider community

The site for this development has been well chosen. It is within the boundaries of the village, as defined by policy S10 of Borne's emerging Core Strategy, and therefore nearby to Small Bere's local services, such as shops, the pub and the village hall. I am aware of the concerns of some in the communitu that the development will mean the loss of some open space that is used for informal recreation. I note however that the scheme includes the provision of a smaller. but landscaped public green area, which will be open to use by all. I am also aware of demand among the community of Small Bere for new houses in the area. Many who have grown up in the area would very much like to remain, but family-size houses such as those proposed rarely come available on the market. This development proposal is therefore welcomed by this section of the communitu.

Policy H9 of Borne's emerging Core Strategy states that proposals for development that are particularly innovative in their approach to reducing the carbon emissions of the district should be considered in a favourable light. As described above in relation to Small Bere's emerging neighbourhood plan, this application certainly falls into this category, and therefore in my view should be given planning permission.

Reference to other bodies in the local community who support your position I understand that this proposal is also supported by the Small Bere Women's Association.

Formal request to speak at the local planning authority committee meeting at which the application may be decided (some local planning authorities require respondents to planning applications to give notice, in their response, of their wish to speak at committee meetings) If this application is to be decided by councillors, please take this as notice that I would like to speak at the meeting of the committee at which this application is expected to be decided. Please let me know the date of the meeting as soon as possible.

Signature

Yours faithfully,

R Jones



# Sample letter or email of objection

Your full address	A Barsetson 6 Smith Lane Small Bere BH21 4BC
Address of the local planning authority department dealing with the application, as stated on the site notice/neighbour notification/newspaper advertisement for the planning application	Development Control Services Borne District Council Civic Centre Biggerton Barset BH21 0AA
Date	5 August 2011
Name of planning officer dealing with case	For the attention of Mr D C Mann, case officer Dear Sir/Madam
Reference	PLANNING APPLICATION NO. 00/0741
One-line summary including what the application proposes, where it is (the site) and who is proposing it (the applicant)	Proposed erection of five houses adjacent to Manor Farm, Back Lane, Small Bere, by Mr E Preneur.

Interest and general view of person writing

Reference to government policy and site-specific local development plan policy which, though not yet adopted, is the most recent and has already been consulted on

Where applicable, reference to the neighbourhood plan for the area I write in connection with the above planning application. I have examined the plans and I know the site well. I wish to object strongly to the development of these houses in this location.

Small Bere is a dispersed settlement where development proposals should be considered very carefully: infilling could ruin the character of the village while estate development would overwhelm it. The protection of Small Bere's visual, historic and archaeological qualities is also supported by Policy C6 in the emerging Core Strategy for Borne (awaiting independent examination), and paragraph 121 of Planning Policy Statement 3 states that inappropriately-designed housing, or design that fails to take opportunities to improve the character of an area, should not be accepted.

The Small Bere neighbourhood plan is also being developed in consultation with the community and Borne District Council. Policy H4 states that beyond market housing provision made in the district's site allocations development plan document only proposals for affordable housing for local people are supported. As the site subject to this proposal is not included in the emerging site allocations development plan document, on which the public have been consulted, it goes against the development plan for Small Bere.

Reference to government policy and to 'planning history' – the local planning authority's previous planning decisions in the area

Reference to other issues which affect the community as a whole, rather than individual interests. You could also mention the parish plan or village design statement, if these exist for your area

Reference to development plan generic development control policy which, though not yet adopted, is the most recent and has already been consulted on, plus references to further issues of concern to the wider community Pressure for the development in the village is considerable, mainly for housing city commuters, but has been successfully resisted in four similar cases (including two on appeal) in the last five years. The reasons for rejecting those schemes also included the inadequacy of the lanes apart from Main Street to accommodate even small increases in traffic, and because road widening would destroy ancient field boundaries. In addition, I am concerned about Barsetshire County Council's proposals to reduce bus services through the village. This could limit opportunities for the residents of the new development to travel by public transport.

The proposed siting of the development is particularly ill-considered: it is on a greenfield site used by many villagers and tourists for recreation and walking dogs, and building here would both diminish the striking view into the centre of the village from the Chase Hills and be prominent from most angles within the village. The chalet style design is out of keeping with the village's strong historic character – no other dwelling in the village has a balcony, for instance. While design issues might be solved by conditions or revised proposals, these could not remedy the siting problem.

Furthermore, there is no need for this kind of open market housing in the village. Borne District has more than five years' supply of housing land to meet the requirements of its emerging core strategy's policy H1. Small Bere already has enough large houses: the only identified need is for affordable housing for residents who work locally, as recently confirmed by your Housing Department's Housing Needs Survey. As an alternative to this proposal, we would support the construction of a terrace of five houses built on Main Street, if it was ensured that these were affordable homes for local people.

Reference to other bodies in the local community who support your position	We understand that the Biggerton and Environs History Society share these concerns.
Formal request to speak at the local planning authority committee meeting at which the application may be decided (some local planning authorities require respondents to planning applications to give notice, in their response, of their wish to speak at committee meetings)	If this application is to be decided by councillors, please take this as notice that I would like to speak at the meeting of the committee at which this application is expected to be decided. Please let me know the date of the meeting as soon as possible.
Signature	Yours faithfully,
	A Barsetson

## Looking for further advice?

Planning Help is a website that will help you to understand the planning system and how to contribute to the decisions that shape your area's future. The website has links to information on national planning policy, addressing issues such as housing, transport and Green Belts. There are also tips on working with your local planning authority and more detail about different aspects of the planning system.

## www.planninghelp.org.uk

This publication is also available online. Visit **www.planninghelp.org.uk** to download a copy.

A short e-learning course on *How to* respond to planning applications is also available at **www.ntselearning.co.uk**. The course examines the step-by-step process outlined in this booklet using real world scenarios. The course is free and available to everyone – simply register on the site to begin.



Printed on paper manufactured by a mill that is registered under the internationally recognised environmental management standard 14001. Produced from 100% EFC (elemental chlorine free) pulp; an environmentally friendly process. Manufactured using mainly natural and renewable energies with material sourced from responsibly managed and sustainable commercial forests. Design: www.michael-stafford.co.uk

All photos CPRE except: front cover John Birdsall/Press Association; page 2, page 48 RHM Architects; page 3 Creatas Images/Thinkstock; page 11 Jenny Haynes; page 19 Olli Weait/Alamy; page 20 Ady Kerry/AK Pictures; page 23 Terry Rook; page 25 Vlad Kol/Shutterstock; page 27 David Hughes/Shutterstock; page 28 Guy Erwood/ Shutterstock; page 31 Andy Boddington; page 33 Paul Doyle/Alamy; page 36 Sean Furey; page 48 Tim Crocker

Funded by the Department for Communities and Local Government (DCLG) as part of the Supporting Communities and Neighbourhoods in Planning project.